

Mannering Colliery Monthly Website Report – March 2024

Site:	Mannering Colliery
Department:	Technical Services
Report Title:	Monthly Environmental Report – March 2024
Report Date:	14 April 2024
Distribution:	Delta Coal website

Mannering Colliery Monthly Environmental Report – March 2024

Table of Contents

Summary	3
Introduction	3
Scope	4
Definitions	
References	
Monitoring Results	5
Water – Quality	
Water – Volume	
Water – Groundwater Discharge	8
Air Quality – Depositional Dust	8
Air Quality – PM ₁₀	9
Air Quality – PM2.5	11
Weather Data	11

Mannering Colliery Monthly Environmental Report – March 2024

Summary

Environmental monitoring results are presented in this report for monitoring undertaken during the period of March 2024.

Introduction

Great Southern Energy Pty Ltd (trading as Delta Coal) operates Mannering Colliery, an underground coal mine at the southern end of Lake Macquarie.

Mannering Colliery operates under the following regulatory instruments:

- Section 66(6) of the *Protection of the Environmental Operations Act 1997*, to make monitoring data related to an Environment Protection Licence (EPL) publicly available;
- Condition 10 & 13, Schedule 5, of Project Approval 06_0311 (as modified) to provide details of monitoring results and environmental performance;
- An Environment Protection Licence (EPL 191) issued under the *Protection of the Environment Operations Act 1997*; and
- A Water Access Licence (WAL40461), Aquifer (Sydney Basin North Coast Groundwater Source) for 450-unit shares (megalitres).

Details of the Mannering Colliery EPL 191 are provided below.

Mannering Colliery Information		
Premises name	Mannering Colliery	
Address	Ruttleys Road, Doyalson, NSW, 2262	
Licensee	Great Southern Energy Pty Ltd	
EPL #	191	
EPL location	EPL 0191 - 16 June 2023	

The overall purpose of this monthly report is to keep stakeholders informed of the environmental monitoring results at Mannering Colliery and maintain a transparent and accountable reporting system.

Mannering Colliery Monthly Environmental Report – March 2024

Scope

This report presents the results from the various environmental monitoring programs undertaken for Mannering Colliery. Results are presented monthly with annual data, averages and trends in data also shown where relevant.

Where applicable, the results of the monitoring programs are compared with the relevant criteria (from the EPL or Project Approval) to assess compliance.

Monitoring results presented include:

- Water quality;
- Water volume;
- Air Quality Depositional Dust
- Air Quality PM₁₀
- Air Quality PM_{2.5}; and
- Meteorological data.

Definitions

g/m²/month – grams per square metre per month;

- kL kilolitre;
- ML megalitre;
- mg/L milligrams per litre;
- TSS total suspended solids;
- µg/L micrograms per litre; and
- µS/cm microSiemens per centimetre.

References

- Project Approval MP06_0311 (as modified)
- Environment Protection Licence 191 (Licence version date: 16 June 2023)
- ALS Dust Deposition Report March 2024
- ALS MC Water Analysis Reports March 2024

Monitoring Results

Water - Quality

Weekly water quality results for discharge point LDP001 are presented below.

March 2024					
EPL	191				
Licensee	Great Southern En	ergy Pty Ltd			
Premises	Mannering Collier	y			
Location	LDP001 (EPA ID # 3	1)			
Sample Frequency	Weekly				
pH limit	6.5 - 8.5				
TSS limit (mg/L)	50				
Oil and grease limit (mg/L)	10				
	Water C	uality Results			
Date	рН	TSS (mg/L)	Oil and grease (mg/L)	Electrical Conductivity (μS/cm)	
5/03/2024	7.78	9	<5	28700	
13/03/2024	8.02	8	<5	19300	
20/03/2024	8.04	10	<5	13900	
25/03/2024	7.96	16	<5	25500	
Average	7.95	10.75	<5	21850	

There were no exceedances of water quality criteria in March 2024 at Mannering Colliery.

Monthly water quality results, primarily metals and metalloids, at LDP001 are presented below for the period.

Jb-Matrix: WATER Matrix: WATER)		Sample ID	LDP001
	Sampli	ing date / time	20-Mar-2024 09:50
ompound CAS Number	LOR	Unit	ES2409131-001
DA (AP) Disselved Malas Antone			Result
D040F: Dissolved Major Anions Sulfur as S 63705-05-5	1	mg/L	78
Silicon as SiO2 14464-46-1	0.1	mg/L	5.3
D093T: Total Major Cations			
Calcium 7440-70-2	1	mg/L	131
Magnesium 7439-95-4	1	mg/L	146
Potassium 7440-09-7	1	mg/L	22
G020F: Dissolved Metals by ICP-MS			
Aluminium 7429-90-5	10	µg/L	<10
Arsenic 7440-38-2	1	µg/L	3
Beryllium 7440-41-7	1	µg/L	<1
Cadmium 7440-43-9	0.1	µg/L	<0.1
Chromium 7440-47-3	1	µg/L	<1
Copper 7440-50-8	1	µg/L	<1
Cobalt 7440-48-4	1	µg/L	2
Nickel 7440-02-0	1	µg/L	8
Lead 7439-92-1	1	µg/L	<1
Zinc 7440-66-6	5	µg/L	<5
Manganese 7439-96-5	1	µg/L	3
Molybdenum 7439-98-7	1	µg/L	2
Selenium 7782-49-2	10	µg/L	<10
Silver 7440-22-4	1	µg/L	<1
Vanadium 7440-62-2	10	µg/L	<10
G020T: Total Metals by ICP-MS			
Aluminium 7429-90-5	10	µg/L	60
Antimony 7440-36-0	1	µg/L	1
Arsenic 7440-38-2	1	µg/L	5
Beryllium 7440-41-7	1	µg/L	<1
EG020T: Total Metals by ICP-MS - Continued			
Barium 7440-39-3	1	µg/L	158
Cadmium 7440-43-9	0.1	µg/L	<0.1
Chromium 7440-47-3	1	µg/L	<1
Copper 7440-50-8	1	µg/L	<1
Cobalt 7440-48-4	1	µg/L	<1
Nickel 7440-02-0	1	µg/L	9
Lead 7439-92-1	1	µg/L	<1
Zinc 7440-66-6	5	µg/L	<5
Lithium 7439-93-2	1	µg/L	327
Molybdenum 7439-98-7	1	µg/L	6
Selenium 7782-49-2	10	µg/L	<10
Silver 7440-22-4	1	µg/L	<1
31Yer /440-22-4	1	µg/L	<1
Tin 7440-31-5			<10
	10	µg/L	
Tin 7440-31-5		µg/L	<10
Tin 7440-31-5 Titanium 7440-32-6 Vanadium 7440-62-2	10		<10 230
Tin 7440-31-5 Titanium 7440-32-6 Vanadium 7440-62-2 Boron 7440-42-8	10 10	μg/L μg/L	
Tin 7440-31-5 Titanium 7440-32-6 Vanadium 7440-62-2 Boron 7440-42-8 Iron 7439-89-6	10 10 50	µg/L	230
Tin 7440-31-5 Titanium 7440-32-6 Vanadium 7440-62-2 Boron 7440-42-8 Iron 7439-89-6 G035F: Dissolved Mercury by FIMS	10 10 50	μg/L μg/L	230
Tin 7440-31-5 Titanium 7440-32-6 Vanadium 7440-62-2 Boron 7440-42-8 Iron 7439-89-6 G035F: Dissolved Mercury by FIMS 7439-97-6	10 10 50 50	µg/L µg/L µg/L	230 60
Tin 7440-31-5 Titanium 7440-32-6 Vanadium 7440-62-2 Boron 7440-42-8 Iron 7439-89-6 G035F: Dissolved Mercury by FIMS	10 10 50 50	µg/L µg/L µg/L	230 60
Tin 7440-31-5 Titanium 7440-32-6 Vanadium 7440-62-2 Boron 7440-62-2 Boron 7440-42-8 Iron 7439-89-6 G035F: Dissolved Mercury by FIMS Mercury 7439-97-6 G035T: Total Recoverable Mercury by FIMS Mercury 7439-97-6	10 10 50 50 0.1	μg/L μg/L μg/L μg/L	230 60 <0.1
Tin 7440-31-5 Titanium 7440-32-6 Vanadium 7440-62-2 Boron 7440-42-8 Iron 7439-89-6 G035F: Dissolved Mercury by FIMS 7439-97-6 G035T: Total Recoverable Mercury by FIMS 7439-97-6	10 10 50 50 0.1	μg/L μg/L μg/L μg/L	230 60 <0.1
Tin7440-31-5Titanium7440-32-6Vanadium7440-62-2Boron7440-62-2Boron7440-42-8Iron7439-89-6G035F: Dissolved Mercury by FIMSMercury7439-97-6G035T: Total Recoverable Mercury by FIMSMercury7439-97-6K055G: Ammonia as N by Discrete Analyser	10 10 50 50 0.1	µg/L µg/L µg/L µg/L µg/L	230 60 <0.1 <0.1

Water – Volume

Monthly water volumes discharged via MC's LDP1 during March 2024 at Mannering Colliery are summarised below.

EPL	191	
Licensee	Great Southern Energy Pty Ltd	
Premises	Mannering Colliery	
Date Sampled	Daily	
Date Reported	Refer report date	
Discharge volume limit	4000 kilolitres per day	
Sampling Point	LDP001 (EPA ID # 1)	
Date (24 hour period)	LDP 1 Volume (kL/day)	Rainfall (mm)
01/03/2024	784.43	0.00
02/03/2024	1234.31	0.40
03/03/2024	1206.46	0.20
04/03/2024	1511.4	0.20
05/03/2024	809.97	0.00
06/03/2024	641.1	0.00
07/03/2024	612.3	0.00
08/03/2024	730.06	0.20
09/03/2024	687.99	0.00
10/03/2024	1111.29	0.00
11/03/2024	773.78	0.00
12/03/2024	916.1	0.00
13/03/2024	680.9	0.00
14/03/2024	599.57	3.80
15/03/2024	912.43	4.40
16/03/2024	467.88	0.40
17/03/2024	59.95	6.80
18/03/2024	548.19	0.00
19/03/2024	2285.91	0.00
20/03/2024	733.46	1.40
21/03/2024	1046.73	0.00
22/03/2024	525.95	0.60
23/03/2024	0	0.00
24/03/2024	396.88	0.20
25/03/2024	1069.86	0.00
26/03/2024	499.42	0.00
27/03/2024	783.35	0.00
28/03/2024	350.64	0.00
29/03/2024	750.94	0.00
30/03/2024	990.62	0.00
31/03/2024	612.47	0.00

Average	784.98kL/day	0.60 mm/day
Maximum	2285.91kL/day	6.8 mm/day

There were no exceedances of volumetric discharge limits at LDP1 in March 2024.

Water – Groundwater Discharge

Groundwater discharged from underground workings to the MCs surface retention Dams has been detailed below. Mannering Colliery operates Water Access License 40461 permitting the extraction of 450 megalitres per financial year and reports annual use to the Water NSW, Water Accounting System (iWAS).

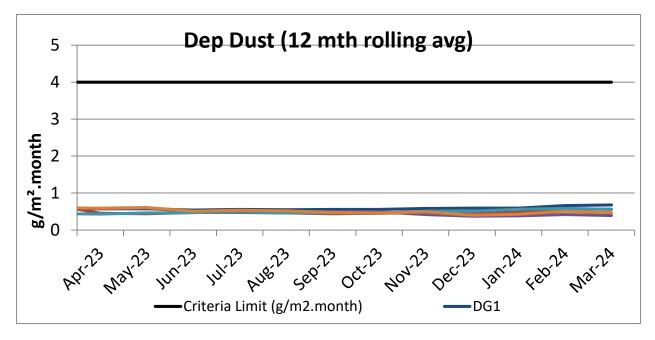
MC Groundwater Pumped to Surface Totals FY2023-2024				
Date (month) GW Discharge (ML/Month) GW Discharge (Cumulative ML YTE				
July 2023	23	23		
August 2023	30	53		
September 2023	26	79		
October 2023	30	109		
November 2023	18	127		
December 2023	28	155		
January 2024	32	187		
February 2024	27	214		
March 2024	22	226		
April 2024				
May 2024				
June 2024				

Air Quality – Depositional Dust

Monthly depositional dust results are shown below.

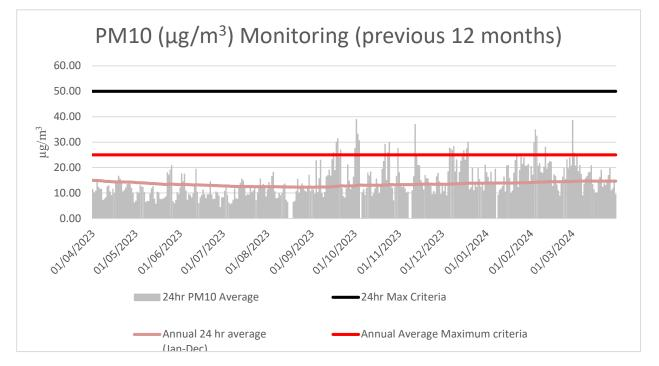
March 2024				
EPL	191			
Limits	Max. total deposited	dust level	4g/m² /month	
	Max. increase in depo	osited dust level	2g/m² /month	
Sampling Date	02/02/2024 - 05/03	/2024		
EPA	ID no.	Site	Insoluble Matter (g/m2/month)	
	3	DG1	1.0	
	4	DG2	0.4	
	5	DG3	0.4	
	6	DG4	0.1	
	7	DG5	0.2	
Sampling locations provided in Delta Coal Air Quality and				
Gre	Greenhouse Gas Management Plan available on the Delta Coal			
Notes: we	bsite.			

A 12-month rolling average of depositional dust concentrations has been presented below. Mannering Colliery's dust gauges are located around the perimeter of the Mannering Colliery site boundary.



Air Quality – PM₁₀

The 24hr PM₁₀ average from Delta Coal's Tapered Element Osciliating Microbalance (TEOM), located at the Mannering Park Sewage Treatment Plant, is presented below for the previous 12 months.



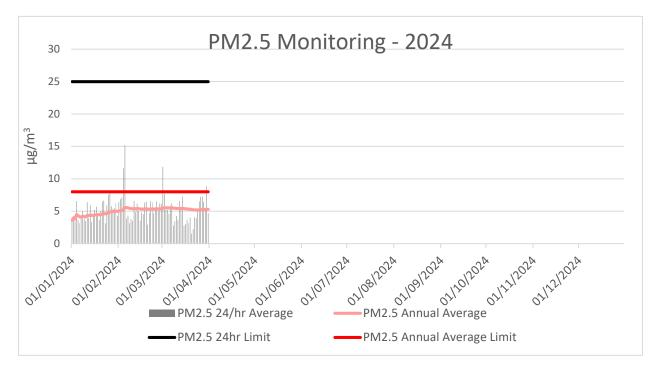
Annual 24hr PM_{10} average maximum criteria for March 2024 was below the annual average maximum criteria limit. A summary of data availability for Delta Coal's TEOM is presented below for the reporting period. Delta Coals TEOM had a data availability of 97.7% for the month of March 2024.

Variable	March	Total	Valid
A/C Temp	100%	8928	8927
A1	100%	8928	8927
A1_Scaled	100%	8928	8927
Bypass Flow	100%	8928	8927
Cap Temp	100%	8928	8927
Case Temp	100%	8928	8927
Config	100%	8928	8927
Dew Point	100%	8928	8927
Dig-In	100%	8928	8927
Dig-Latch	100%	8928	8927
ESN	100%	8928	8927
Filter Freq	100%	8928	8927
Filter Load	100%	8928	8927
Humidity	100%	8928	8927
MC	100%	8928	8927
MC 12Hr	100%	8928	8927
MC 1Hr	100%	8928	8927
MC 24Hr	100%	8928	8927
MC 30min	100%	8928	8927
MC 8Hr	100%	8928	8927
MC Total	100%	8928	8927
Mobile Signal	1,00%	8928	8927
Noise	100%	8928	8927
PM10 Flow	100%	8928	8927
Pressure	100%	8928	8927
Site	0.0%	8928	0
Temperature	100%	8928	8927
Tube Temp	100%	8928	8927
Vac Pressure	100%	8928	8927
Volts	100%	8928	8927

Mannering Colliery Monthly Environmental Report – March 2024

Air Quality – PM2.5

Delta Coal utilises PM_{2.5} data obtained from Delta Electricity owned and operated beta attenuation monitor (BAM). The PM_{2.5} monitor is located on Tingley Road, Wyee.



There were no exceedances of the PM_{2.5} daily average limit in March 2024. The 12-month rolling average PM_{2.5} value on 29 March was 5.3 μ g/m³. PM_{2.5} data availability in March was 100%. The 2024 year to date PM_{2.5} data availability is 100%.

Weather Data

A summary of weather data recorded by a meteorological monitoring station at the adjacent Mannering Colliery is presented below for the year to date. (EPA ID no. 26).

Monthly Weather Data 2024					
Licensee	Great Southern Energy Pty Ltd	Great Southern Energy Pty Ltd			
Location	Mannering Colliery Meteorological station	Mannering Colliery Meteorological station			
Date published	Refer report date	Refer report date			
Date sampled	Daily				
Date obtained	11 March 2024				
Month	Total Rainfall/Month (mm)	Min Temp	Max Temp		
Jan-24	53.6	13.8	40.9		
Feb-24	163	16.4	39		
Mar-24	18.6	13.3	33.8		

Mannering Colliery Monthly Environmental Report – March 2024

Variable	March	Total	Valid
Baro (Corrected)	100%	2976	2976
10m Temp	100%	2976	2976
2m Temp	100%	2976	2976
A1	100%	2976	2976
A1_Scaled	100%	2976	2976
Assumed Temp	100%	2976	2976
Barometric	100%	2976	2976
Config	100%	2976	2976
Daily Evap	100%	2976	2976
Daily Rain	100%	2976	2976
Delta T	100%	2976	2976
Dew Point	100%	2976	2976
Dig-In	100%	2976	2976
Dig-Latch	100%	2976	2976
ESN	100%	2976	2976
FDI	100%	2976	2976
Heat Index	100%	2976	2976
Humidity	100%	2976	2976
Mobile Signal	100%	2976	2976
Rain	100%	2976	2976
Raw Evap	100%	2976	2976
S Class	100%	2976	2976
Scalar WS	100%	2976	2976
Sigma	100%	2976	2976
Site	0.0%	2976	0
Solar Radiation	100%	2976	2976
Vector WD	100%	2976	2976
Vector WS	100%	2976	2976
Volts	100%	2976	2976
Wind Chill	100%	2976	2976
Wind Direction	100%	2976	2976
Wind Speed	100%	2976	2976
WS Avg	100%	2976	2976
WS Gust	100%	2976	2976